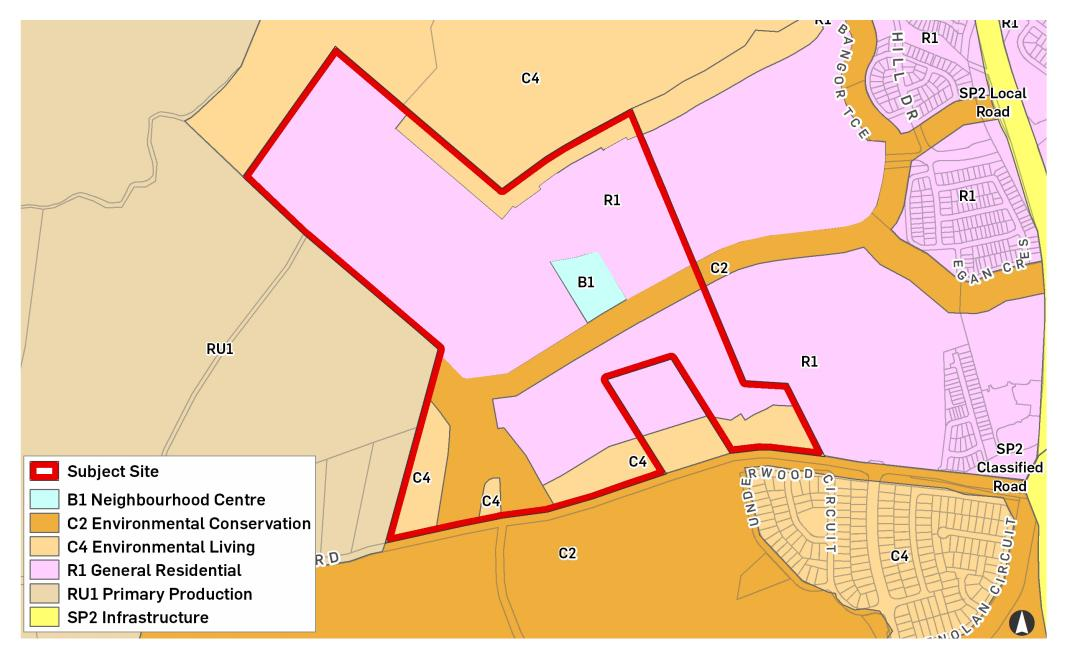


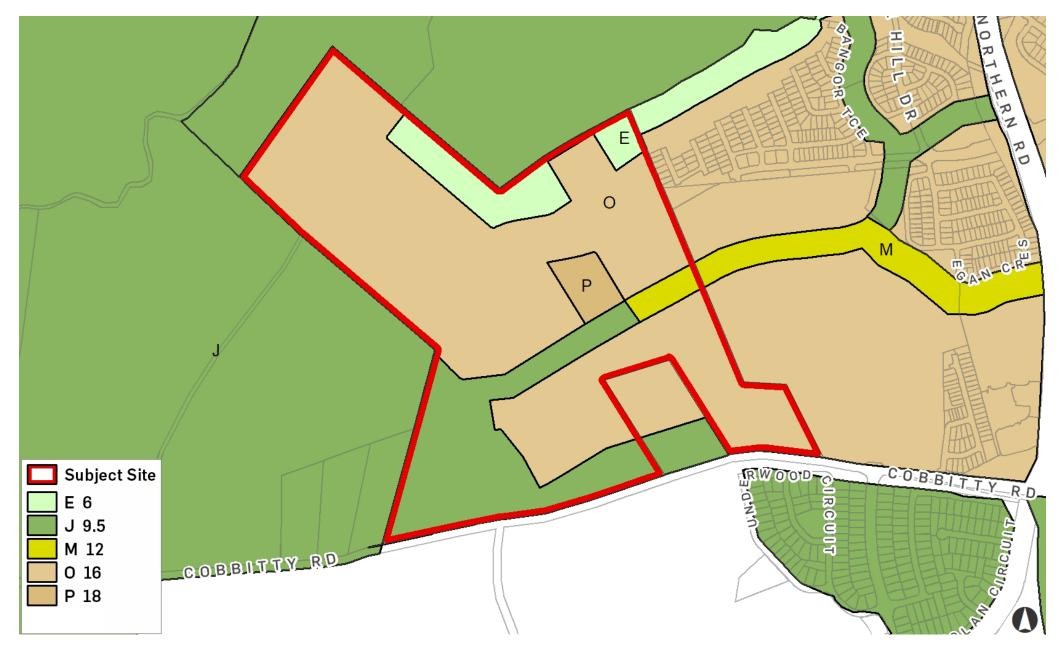
EXISTING LAND USE ZONING MAP

DATE: JUNE 2024



PROPOSED LAND USE ZONING MAP

DATE: AUGUST 2024

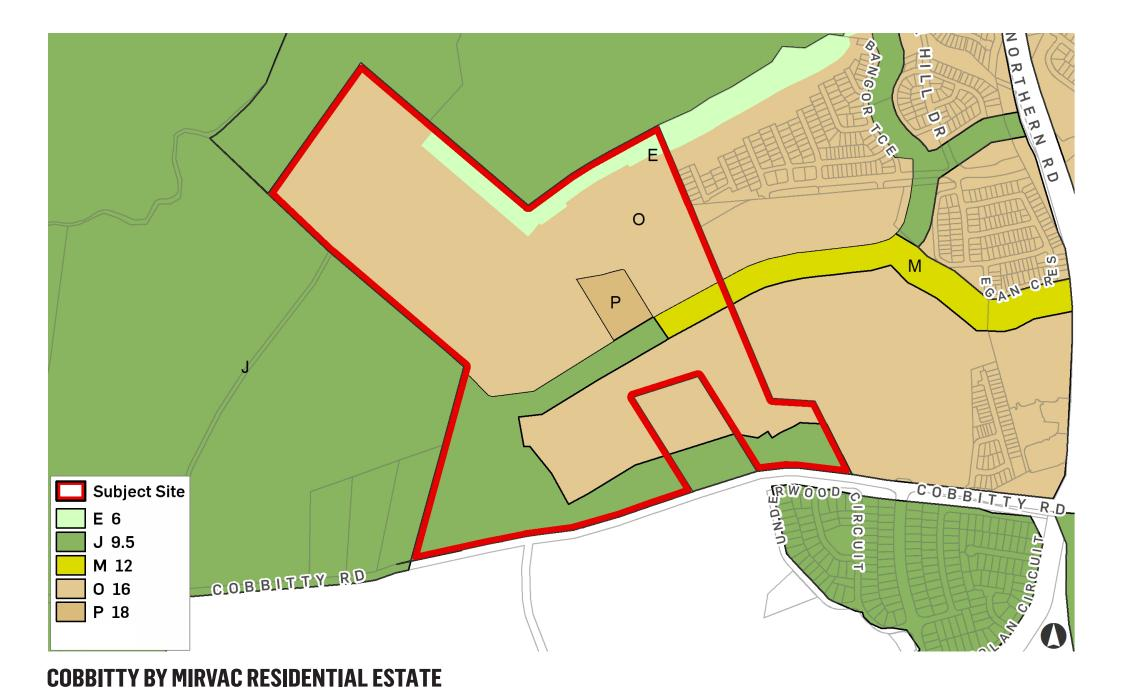


EXISTING HEIGHT OF BUILDINGS MAP

DATE: AUGUST 2024

PROPOSED HEIGHT OF BUILDINGS MAP

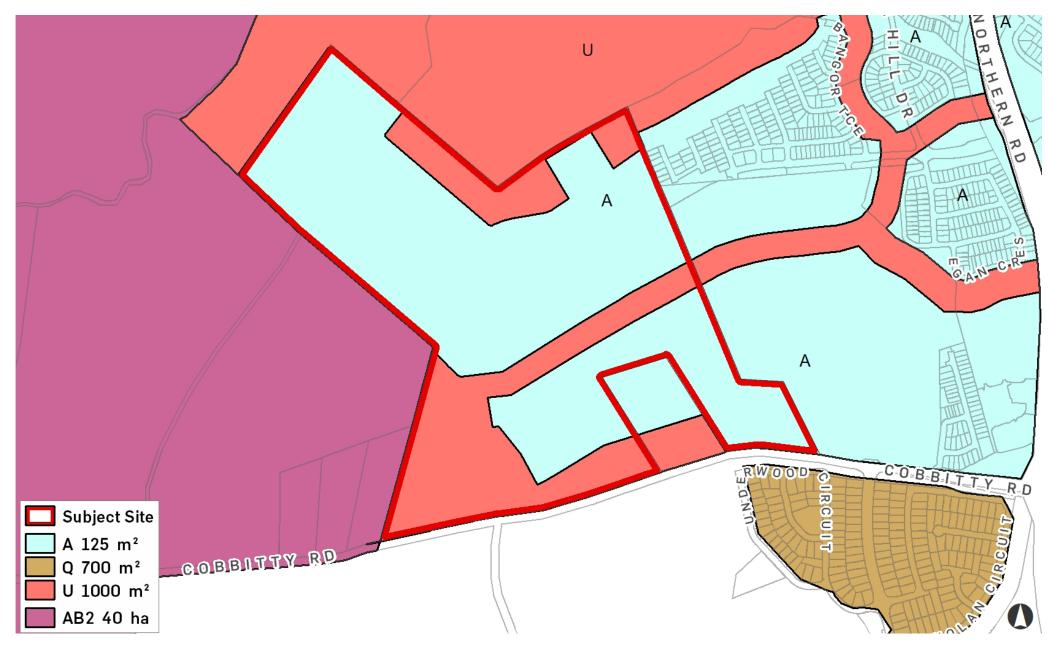
DATE: AUGUST 2024



PROPOSED MINIMUM LOT SIZE MAP

DATE: JUNE 2024

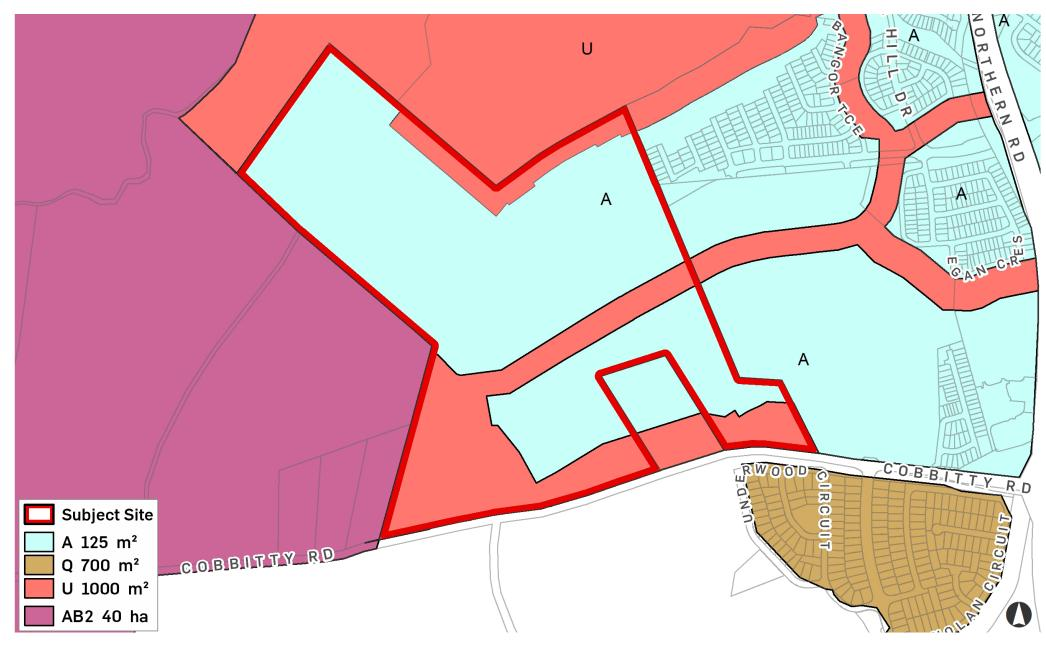


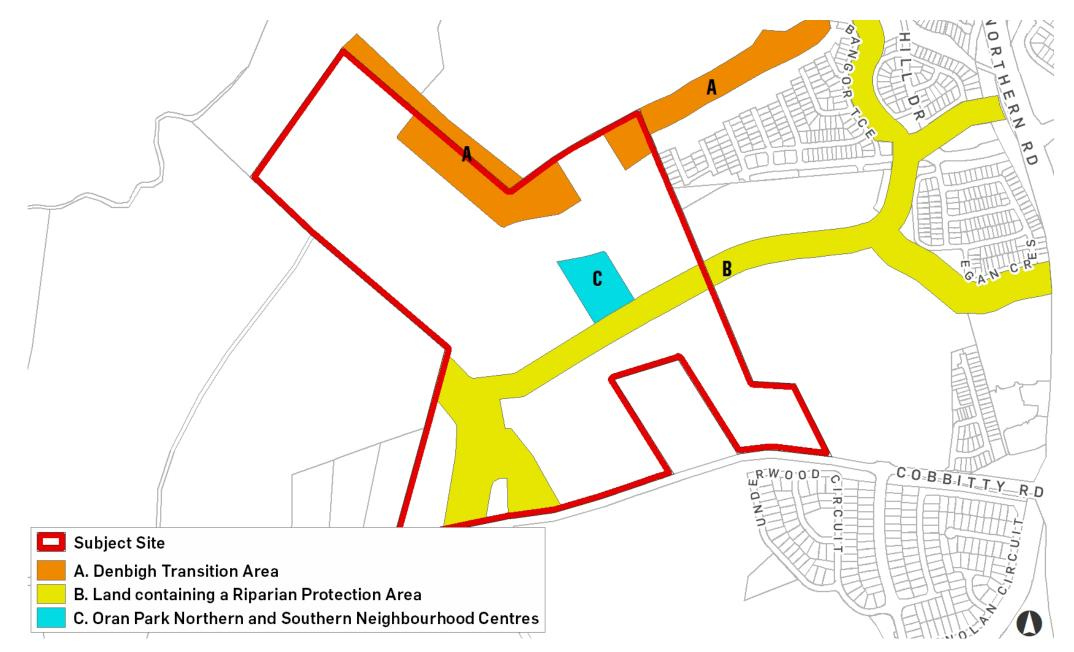


PROPOSED MINIMUM LOT SIZE MAP

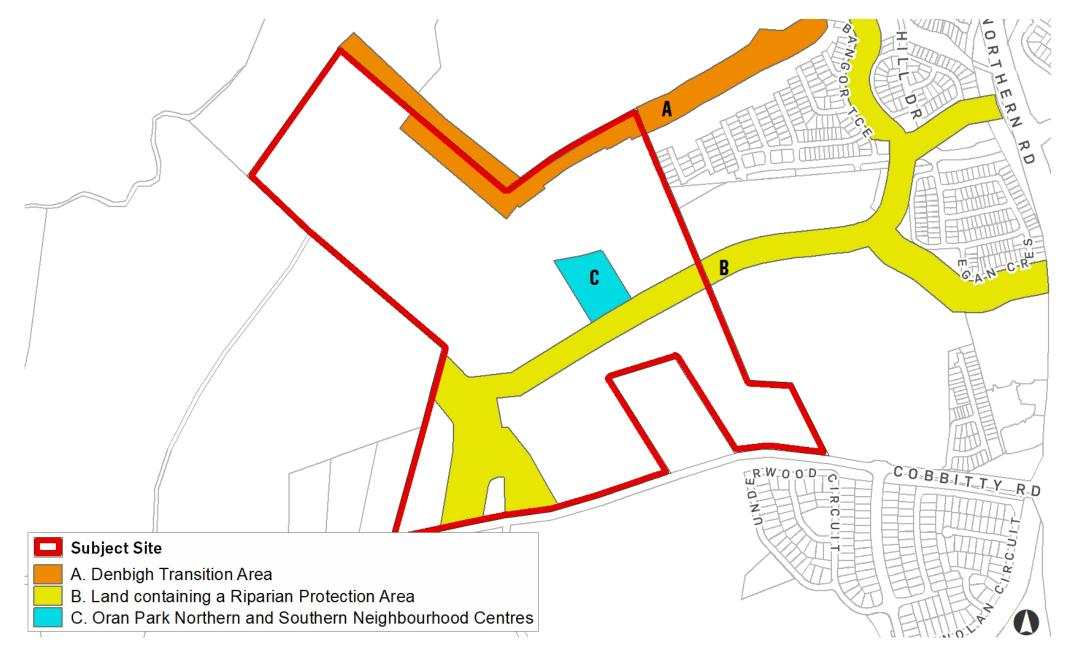
DATE: AUGUST 2024

COBBITTY BY MIRVAC RESIDENTIAL ESTATE





EXISTING SPECIAL AREAS MAP



PROPOSED SPECIAL AREAS MAP